

भारत सरकार/Government of India पृथ्वी विज्ञान मंत्रालय / Ministry of Earth Sciences भारत मौसम विज्ञान विभाग / India Meteorological Department मौसम विज्ञान केंद्र, गोवा / Meteorological Centre, Goa आलतिनों पणजी -403001/ Altinho Panaji -403001 वेबसाइट/ Website: https://mausam.imd.gov.in/goa/



Dated: 07.06.2024 Time of Issue: 1230 Hours IST

Special bulletin - 2

Increase in Southwest monsoon rainfall activity over Goa

Increase in Southwest monsoon rainfall activity over Goa

✤ The shear zone now runs roughly along 16°N between 3.1 km & 5.8 km above mean sea level.

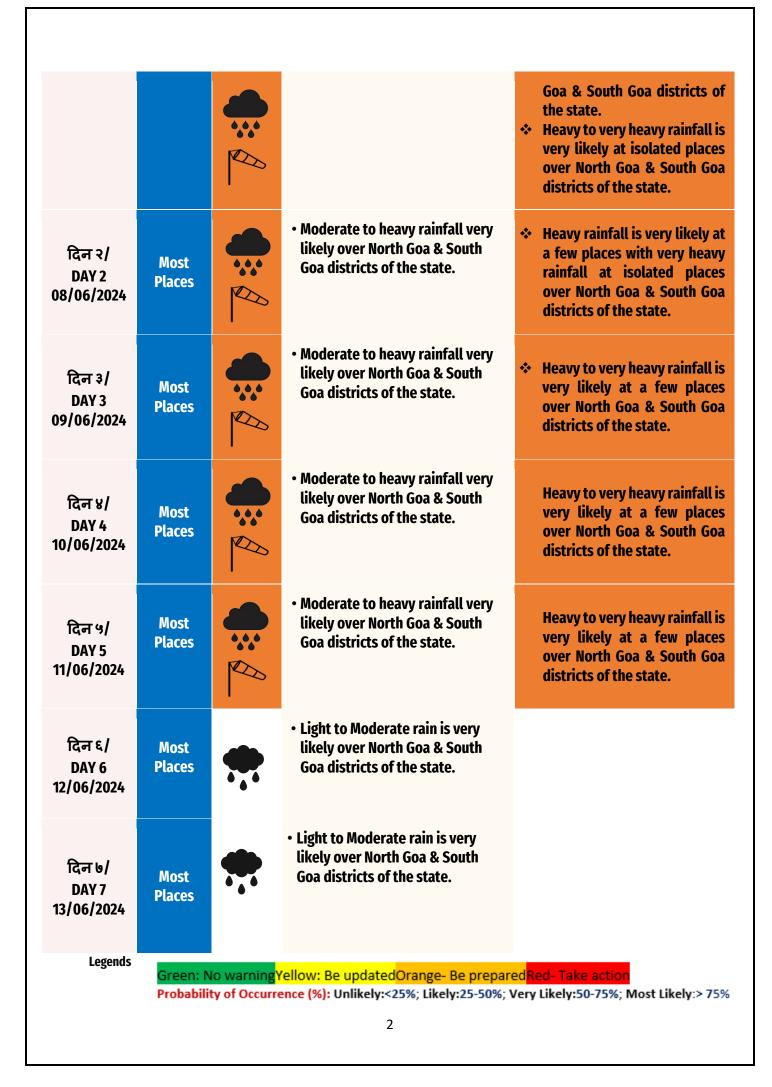
Under the influence of the east west oriented shear zone, rainfall activity is very likely to increase in the coming days over North & South Goa.

♦ Heavy rainfall (rainfall>64.4mm in 24 hrs) to very heavy rainfall (rainfall>115.5mm in 24 hrs) is very likely at isolated places on 07th June 2024. Heavy rainfall is very likely at a few places with very heavy rainfall at isolated places is very likely over both the North & South Goa districts on 8th June 2024. Heavy to very heavy rainfall is very likely at a few places on 09th, 10th & 11th June 2024. Short intense spells and winds gusting to around 50kmph likely along with the rainfall spells.

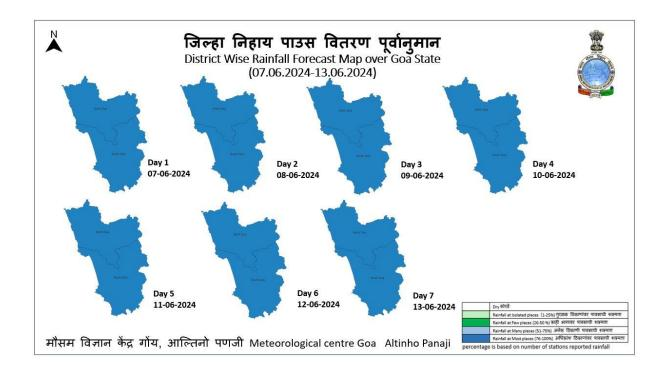
♦Widespread rainfall with thunderstorm/lightning very likely over North & South Goa districts on 07th June 2024.

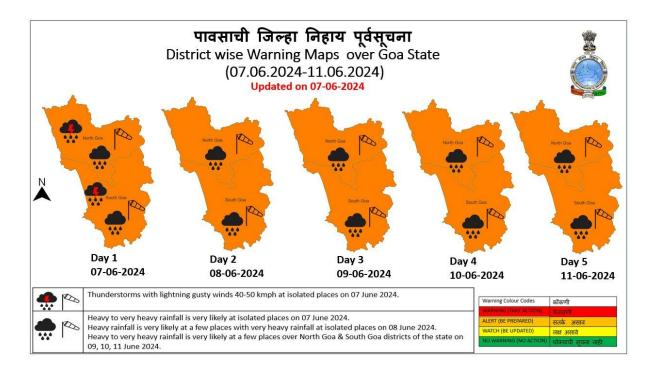
WEATHER FORECAST AND WARNINGS FOR DISTRICTS OF GOA

DAY	Distribution	Colour code	पूर्वानुमान Forecast	चेतावनी Warning	
दिन १/ DAY 1 07/06/2024	Most Places		 Light to Moderate rain/ thundershowers is very likely over North Goa & South Goa districts of the state. 	Thunderstorm accompanied with lightning & winds gusting to 40-50 kmph very likely at isolated places over North	



Dry	Isolated	Few	Many	Most places
(0 stations)	(< 25% stations)	(25-50% stations)	(51-75% stations)	(<u>></u> 75% stations





Possible Impact of Heavy to very heavy rainfall during the forecasting period

- Possibility of Cloud to ground lightning
- Some pooling of water on roads and low lying areas
- Localized mudslides
- Rough sea conditions along the coast
- Possibility of traffic congestions

• Short term water logging/flooding of roads and low lying areas leading water entering homes and shops at areas such as 18th June road, Patto, Mala, Talegao and other vulnerable areas.

- Roofing sheets may get dislocated in strong winds
- Possibility of water inundation on agriculture fields
- Fall of weak trees and weak structures, trees may uproot, breaking of branches and major damage to horticulture crops
- Localized and short-term disruption to municipal services (water, electricity)
- Temporary fall in visibility during intense spells of rain
- Community services may be affected

During heavy rainfall or flood like situations:

- Avoid staying near weak trees/structures or areas vulnerable for landslides/rock falls
- Do not drive into flooded areas. Follow traffic advisories that are issued in this regard.
- Avoid going to areas that face the water logging problems often.
- Take safety measures while dealing with electric power.

Strong winds and rough sea conditions:

- Beach sports activities may be regulated or stopped.
- Tourists should not be permitted to enter sea while rough sea conditions prevail

Possible Impact of Thunderstorm and lightning with winds during the forecasting period

- Possibility of Cloud to ground lightning
- Some pooling of water on roads and low lying areas
- Rough sea conditions along the coast
- Possibility of traffic congestions
- Short term water logging/inundation on roads and low lying areas
- Possibility of water inundation on agriculture fields
- Fall of weak trees and weak structures
- Localized and short-term disruption to municipal services (water, electricity, etc.)
- Temporary fall in visibility during intense spells of rain

•

The warnings are issued based on latest observations and numerical weather prediction model guidance. Please be regularly updated with the latest warnings and forecasts issued by IMD in coming days as the warning colours may be upgraded.

3 days' impact based forecast available at:

https://mausam.imd.gov.in/goa/mcdata/ibf.pdf

Daily weather forecast is available at:

https://mausam.imd.gov.in/goa/mcdata/dwr1.pdf

Weather & Fishermen warnings are available at:

https://mausam.imd.gov.in/goa/mcdata/warnings.pdf

For latest weather updates, kindly visit the IMD Goa website

https://mausam.imd.gov.in/goa/

Meteorological Centre Goa India Meteorological Department Altinho, Panaji, Goa 403001 India Email: mc.goa@imd.gov.in